

Riparian Trees for River Shade and Enhanced Habitat Benefits

Ses Wright
Project Officer

Need for More Riparian Trees along the Rother highlighted by the Recent Rother River Improvement Project at Shopham 2013/14





Shopham River Works: Formal Planning Consent required a Tree Assessment



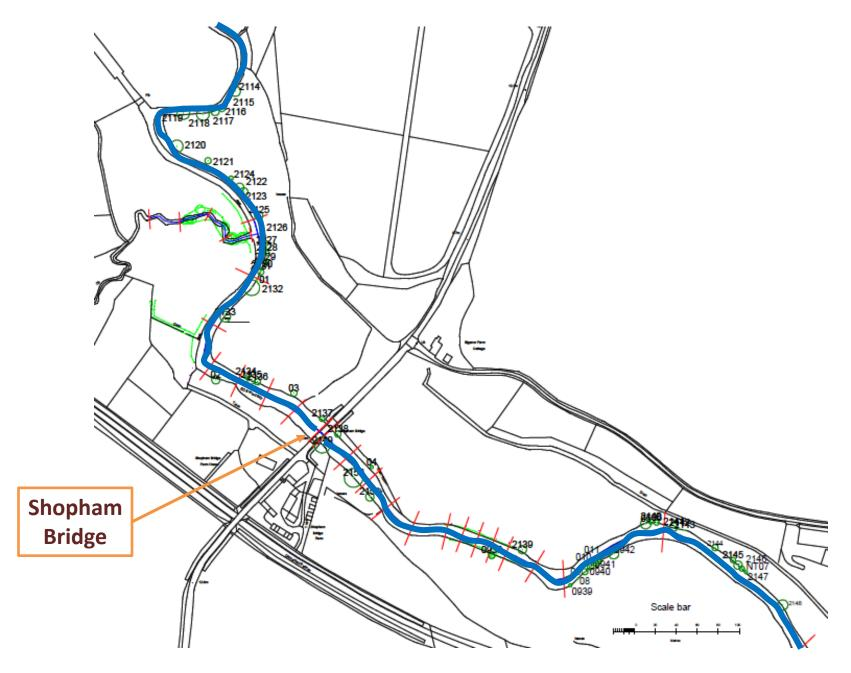




Rother Tree Survey
Shopham Bridge
2013



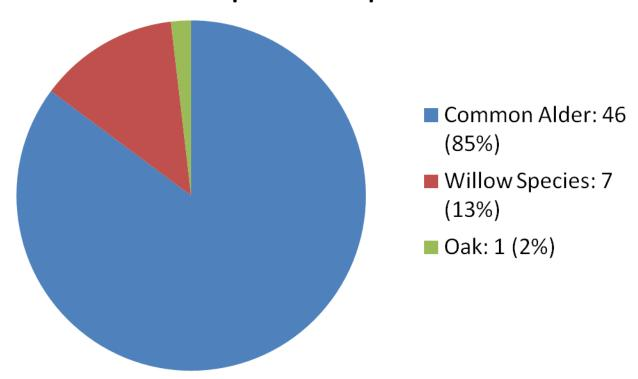
Rother Tree Survey from Shopham Bridge





- Many reaches along the main Rother channel have poor bankside tree cover
- Above photograph is fairly typical with tree cover set further back from the main channel (perhaps reflects past flood management approaches and historic canalisation works)
- Highly incised river banks can complicate tree planting

ARRT 2013 Rother/Shopham Tree Survey: Number & Species of Riparian Trees



- Predominance of the Common Alder (Alnus glutinosa)
- Of which approx. 75% are mature and 25% dead
- No young Alder trees recorded
- Many Alders are in poor/declining condition due to the fungal *Phytophthora* disease

Of the Mature Alders Surviving:

roughly 2/3 are in Poor/Declining Condition andapproximately 1/3 are in Fair Condition





Benefits of Riparian Trees

Bank Stability


- → Roots Buttress Banks & Limit Erosion
- → Improves Soil Strength & Drainage

Limits Suspended Solids (SS)

- → Reduces Runoff from Land & Bankside Erosion/Scour
- → Past Research indicates up to 30% Total Fine SS in Rother may come from Bankside Erosion
- → High SS can: Smoother Potential Spawning Sites
 - Limit Oxygen to Fish Eggs & Emerging Fry
 - Limit Invertebrate/Mollusca/Plant Food Sources
 - Potential Gill Damage + ↓ Resistance to Diseases

Promotes River Shade

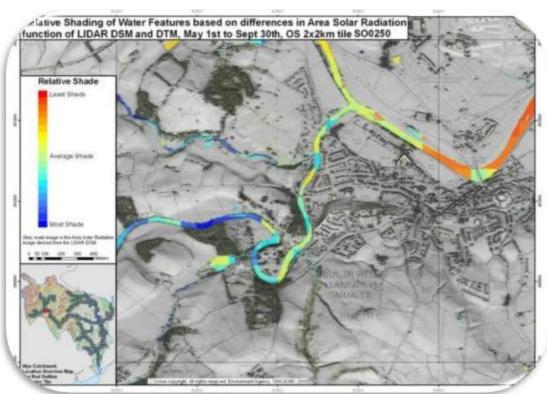
- → UK Govt. Climate Change Panel Predict † 2-4°C Summer Ave. Temp's by 2050
- → Parts Southern England already experienced High River Temp's (e.g. > 31°C; Sea Trout threshold: 22°C)
- → Rivers are Sensitive to Climate Change and will Rise inline with Air Temperature
- → Riparian Shade Lowers Max' Temps by 2-3°C compared with open unshaded rivers (1.5°C lower on average)



∘ Enhances Habitat → Provides Food Web; Protection against Predators & Flood Flows

EA Riparian Shade Maps for the Rother Catchment (& Arun & Western Streams)





- shows relative shade along the river, gaps in tree cover
- to be used alongside local knowledge, landowners & angling clubs to identify best places for riparian tree planting
- headwaters down to "two-thirds provide best shade efficiencies
- lower reaches still benefit from thermal refugia especially if there are impounded reaches with silt deposition
- potential financial support for stock fencing and cattle drinking

Many thanks for listening – if you would like to discuss potential riparian tree planting please get in touch with the Arun & Rother Rivers Trust (ARRT)

Thanks is given to the Woodland Trust for assisting with funding to help identify sites for riparian tree planting and the Sussex Wildlife Trust for on-going support





